#### TOWN CENTRE REGENERATION INTERACTIVE MAP

Please click **here** to begin navigating the interactive map from the main page.

Please click on the areas below to immediately navigate to them:

**Heritage Action Zone** 

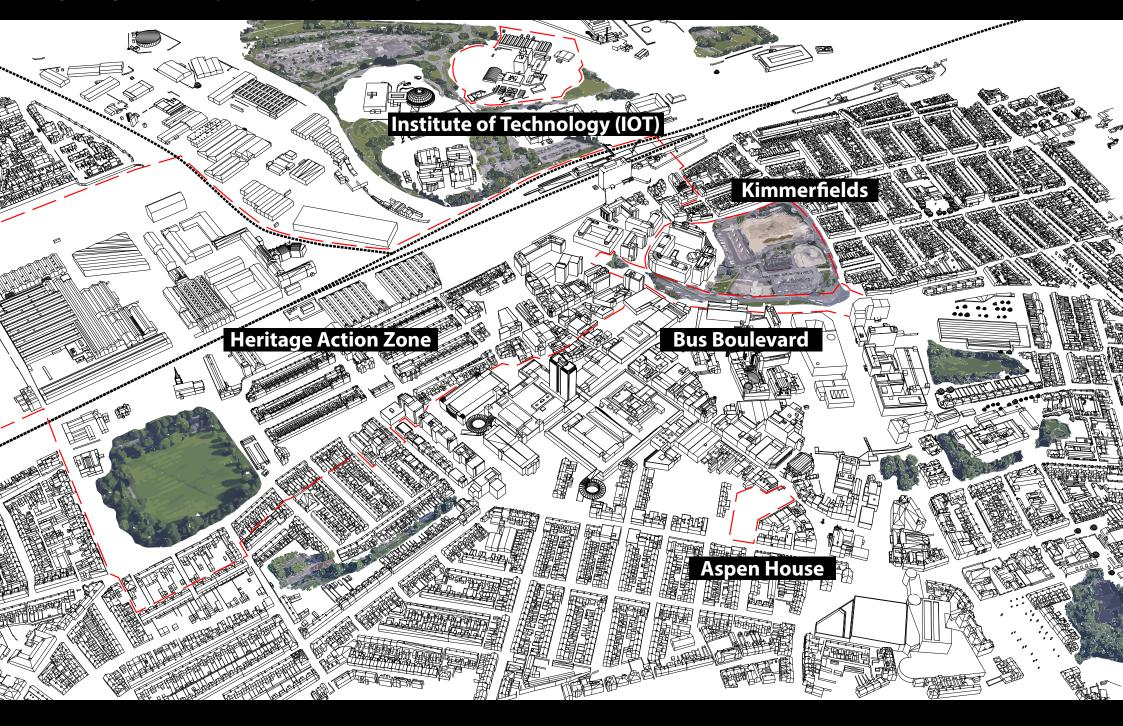
**Kimmerfields** 

**Bus Boulevard** 

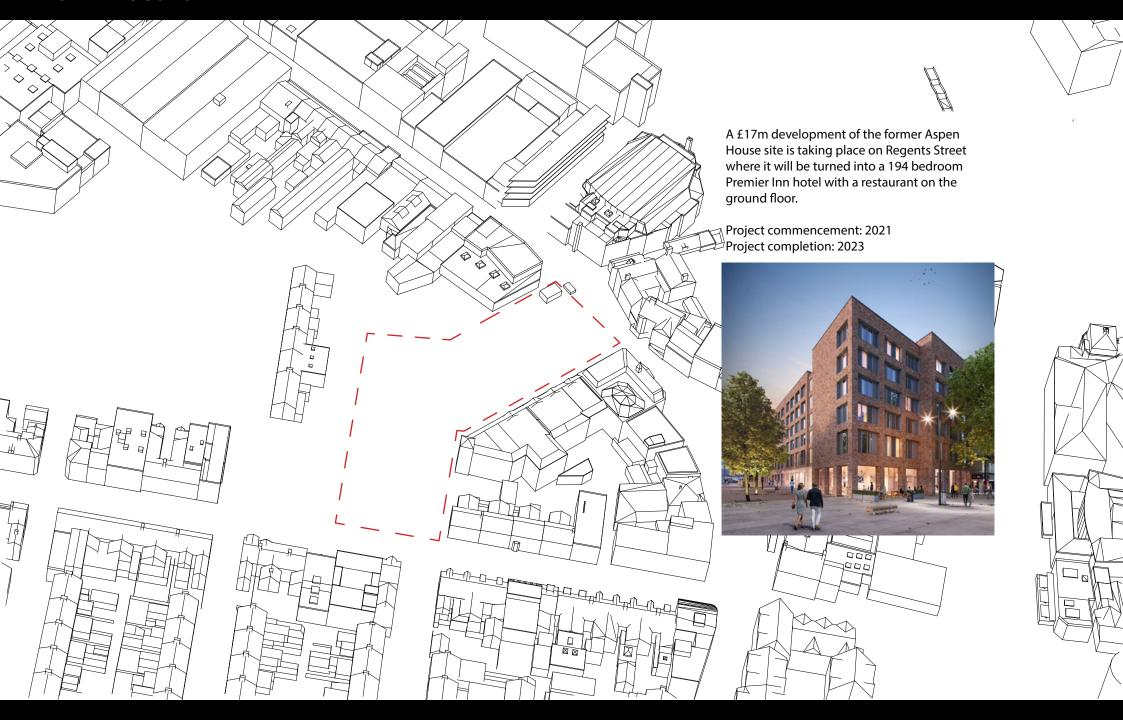
**Aspen House** 

**Instritute of Technology (IOT)** 

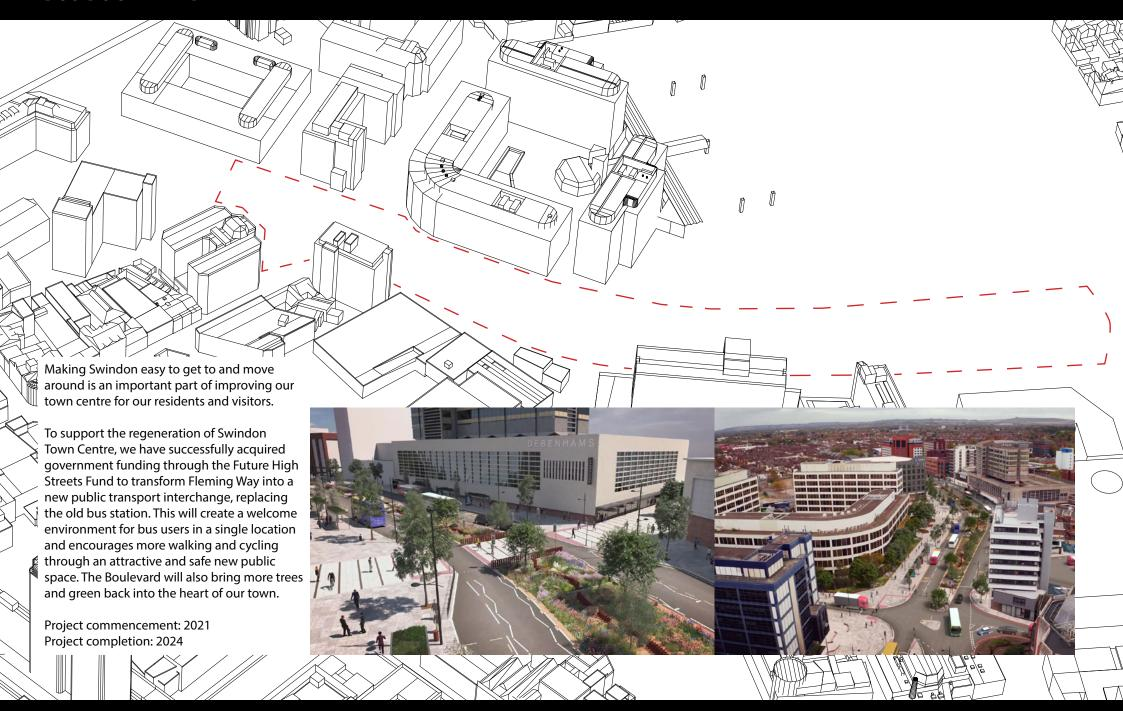
# **TOWN CENTRE REGENERATION INTERACTIVE MAP**



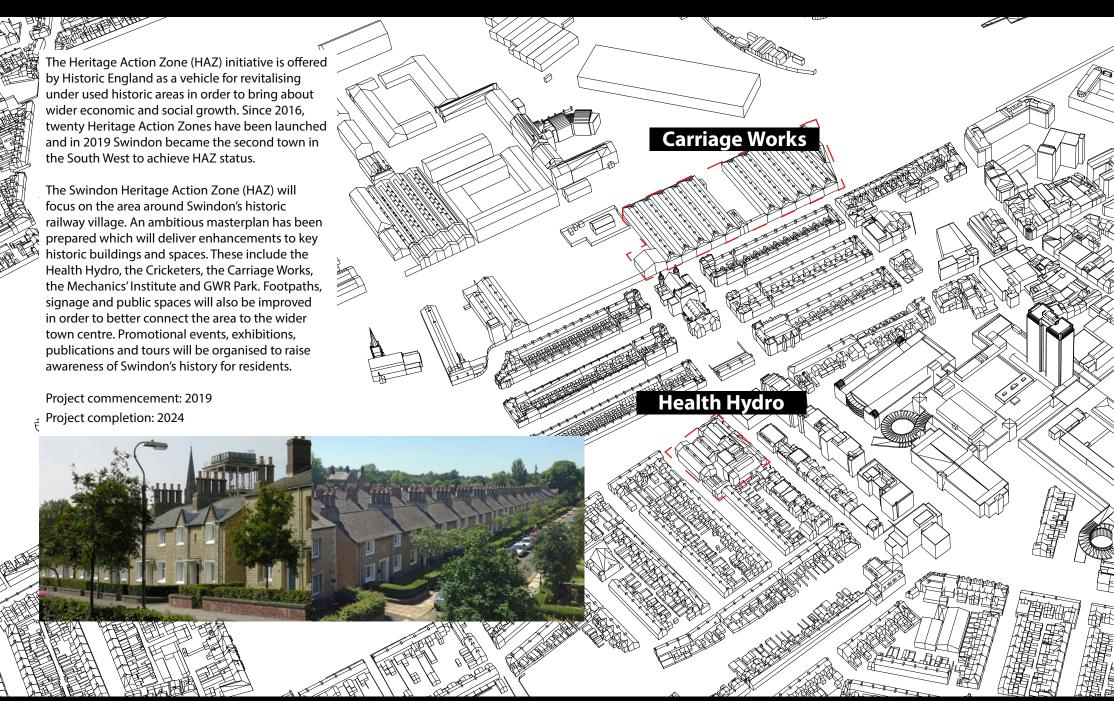
# **ASPEN HOUSE SITE**



### **BUS BOULEVARD**



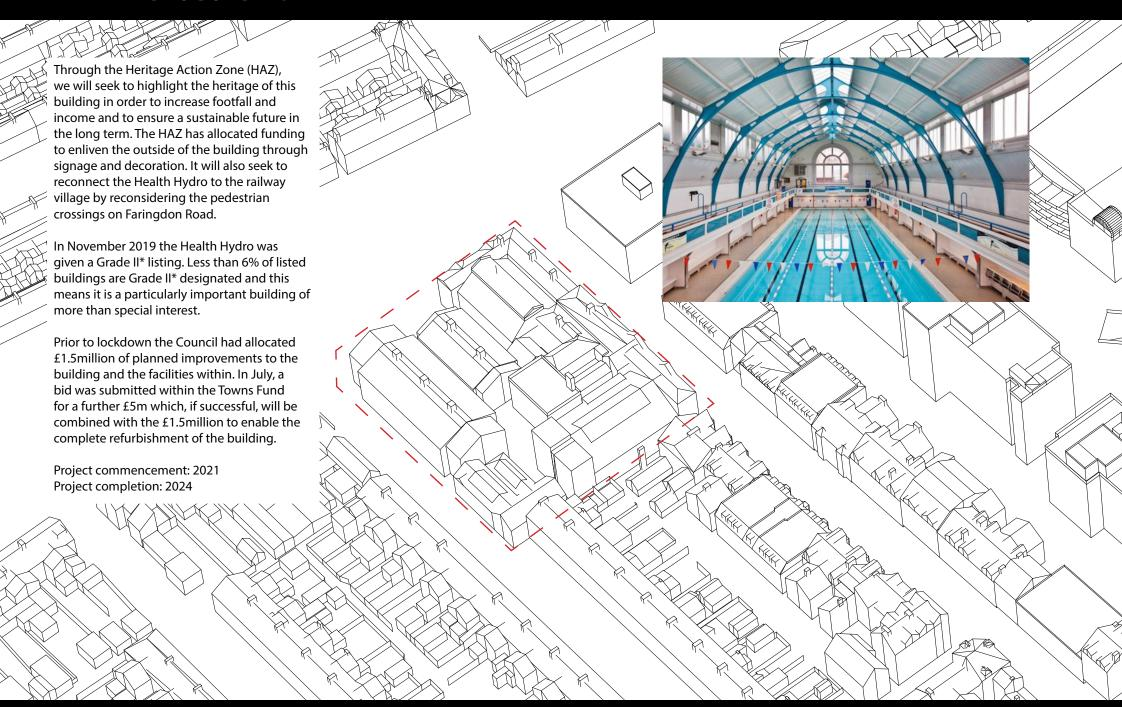
# **HERITAGE ACTION ZONE (HAZ)**



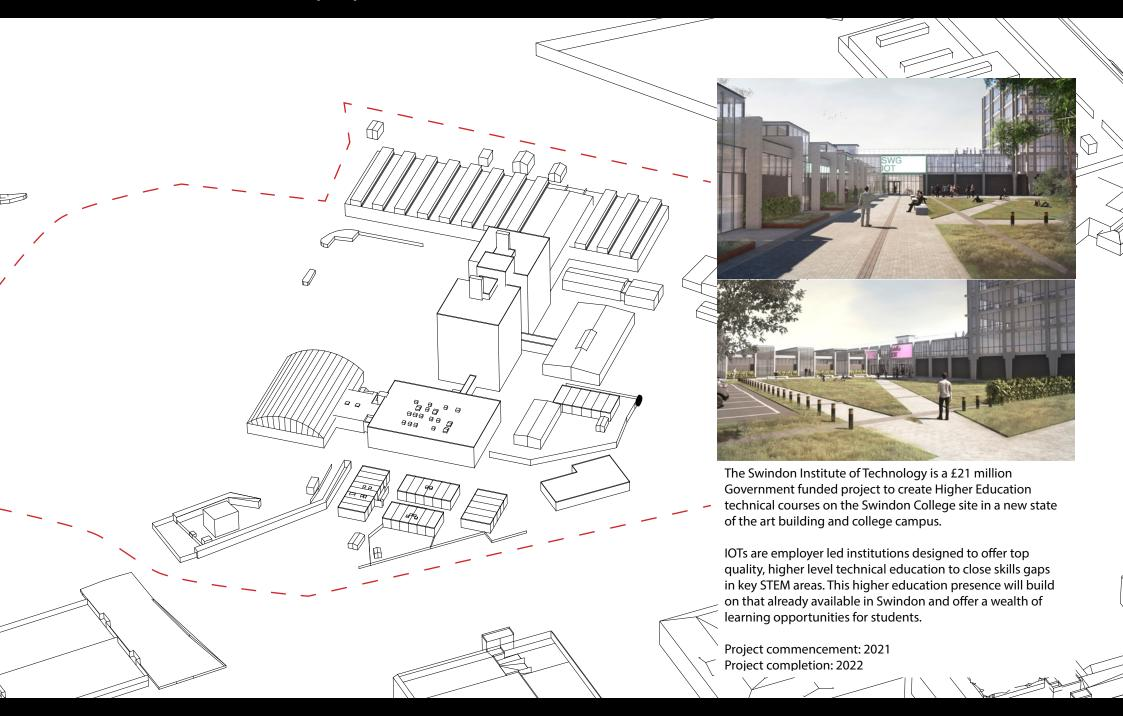
### **CARRIAGEWORKS**



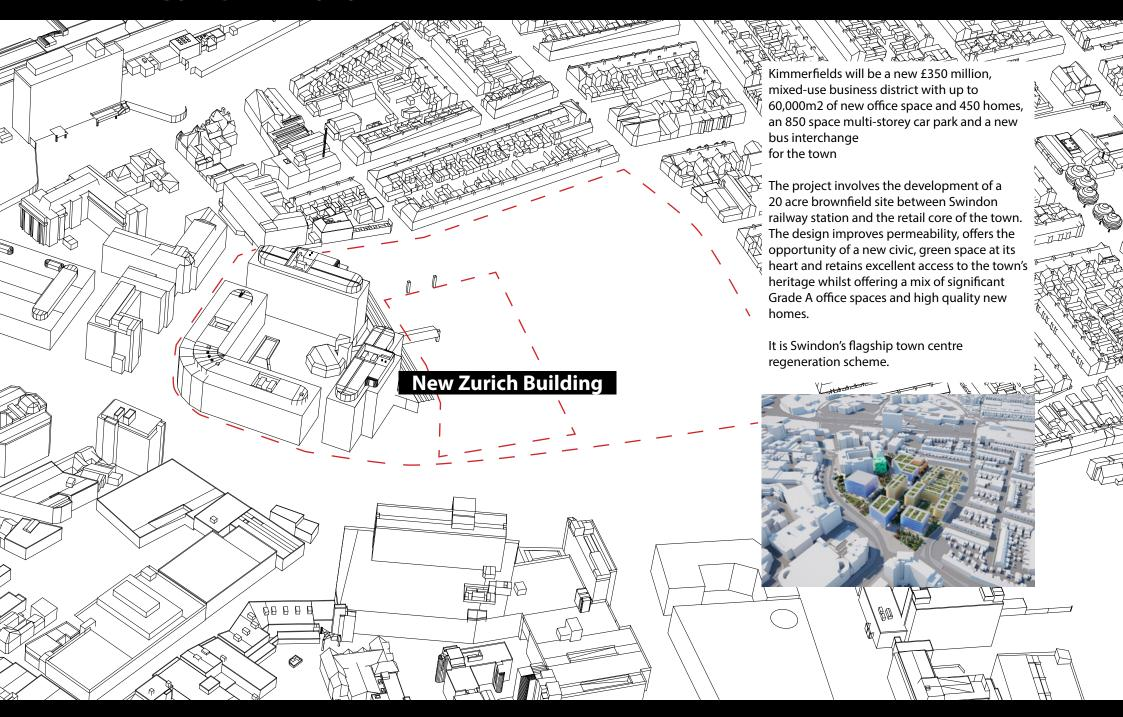
### **HEALTH HYDRO BUILDING**



# **INSTITUTE OF TECHNOLOGY (IOT) SWINDON COLLEGE**



### **KIMMERFIELDS REGENERATION SITE**



### **ZURICH BUILDING**

