Proposed Modifications

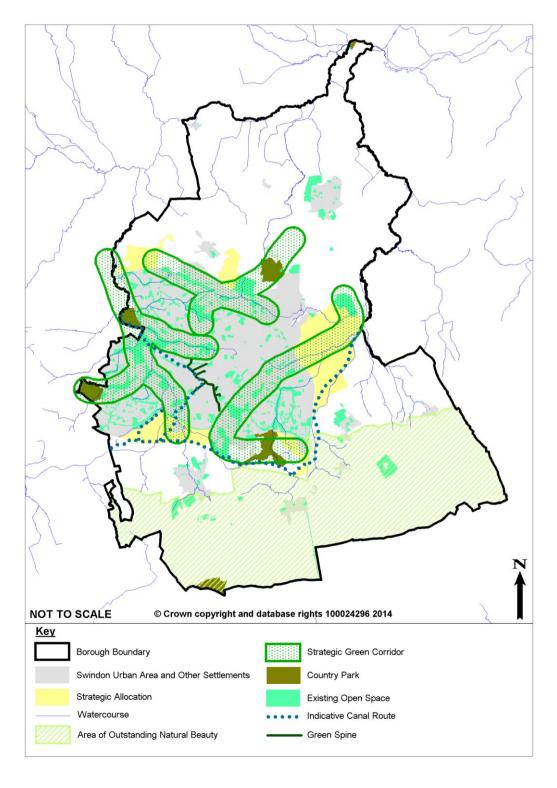
Appendix 1: Inset Maps

Document Inset Map Modification

Proposed Modification Number: MM23

Inset Map: Figure 7 'Indicative Green Infrastructure Concept Map'

Modification: Insert New Figure

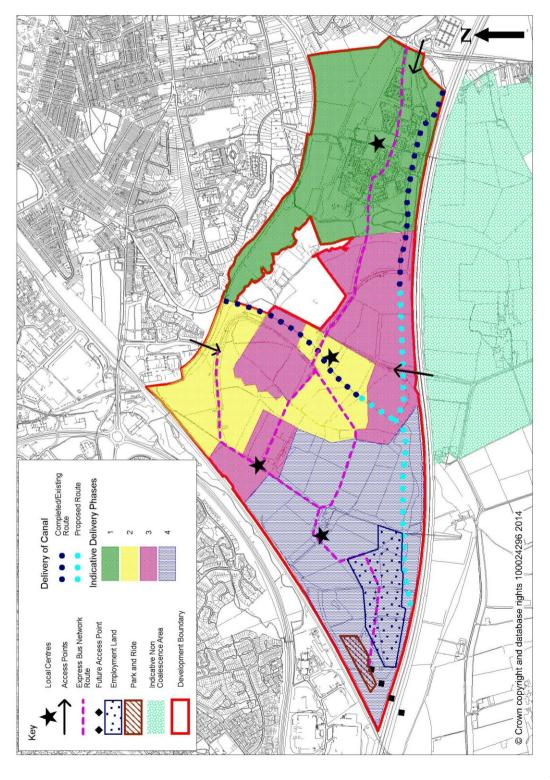


Document Inset Map Modification

Proposed Modification Number: MM33

Inset Map: Figure 9: Wichelstowe Inset Diagram

Modification: Insert Revised Figure 9 (A4 Inset Map) (not to scale)

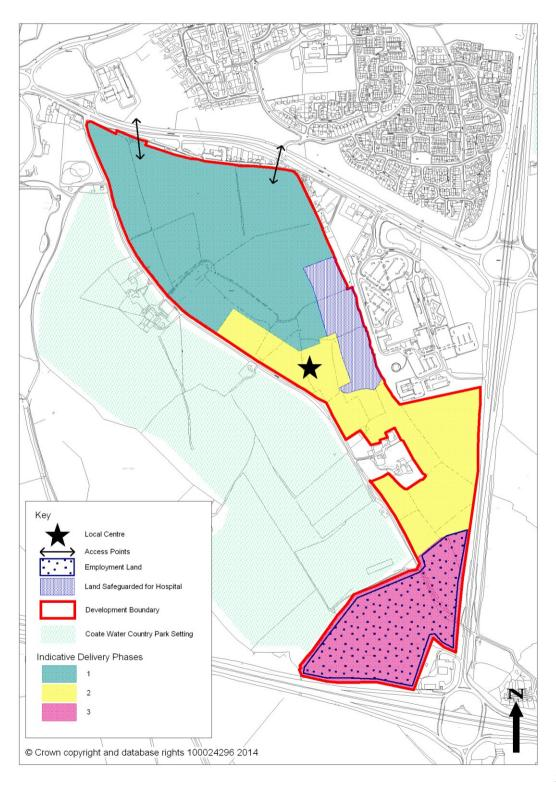


Document Inset Map Modification

Proposed Modification Number: MM37

Inset Map: Figure 10: Commonhead Inset Diagram

Modification: Insert Revised Figure 10 (A4 Inset Map) (not to scale)

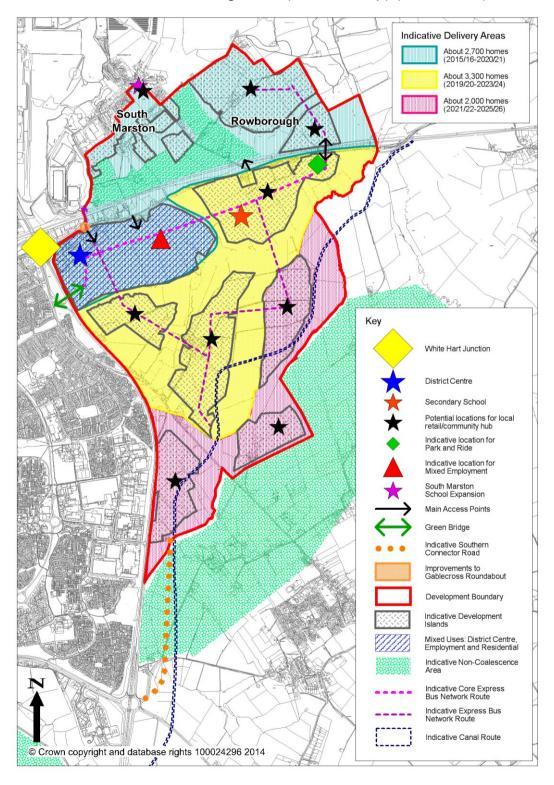


Document Inset Map Modification

Proposed Modification Number: MM46

Inset Map: Figure 11: New Eastern Villages Inset Diagram

Modification: Insert Revised Figure 11 (A4 Inset Map) (not to scale)

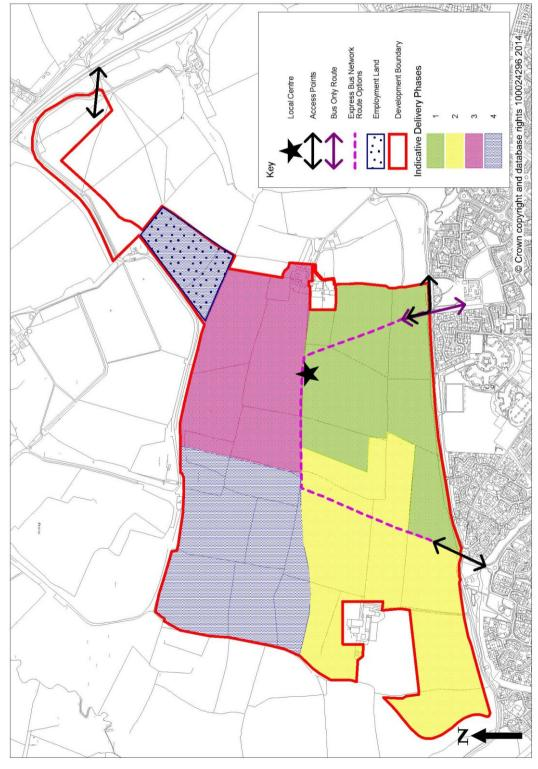


Document Inset Map Modification

Proposed Modification Number: MM53

Inset Map: Figure 12: Tadpole Farm Inset Diagram

Modification: Insert Revised Figure 12 (A4 Inset Map) (not to scale)

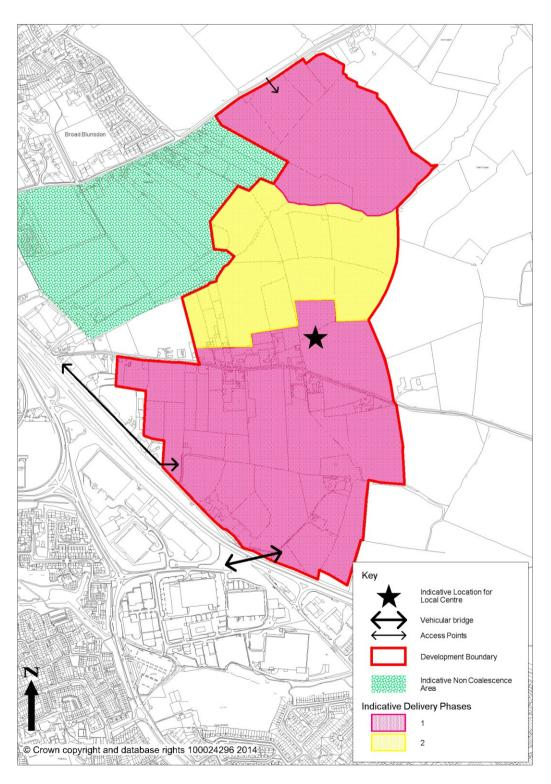


Proposed Map Modifications

Proposed Modification Number: MM57

Inset Map: Figure 13: Kingsdown Inset Diagram

Modification: Insert Revised Figure 13 (A4 Inset Map) (not to scale)



Document Inset Map Modification

Proposed Modification Number: MM60

Inset Map: Figure 14: South Marston Inset Diagram

Modification: Inset New Figure (not to scale)

